N	O 1	2	
IИ	U	Э.	

- 1. The boundary lines between different soil strata, as shown on the Soil Boring Records, are approximate and may be gradual.
- 2. The drillers' field log contains a description of the soil conditions between samples based on the equipment performance and the soil cuttings. The Soil Boring Records contain the description of the soil conditions as interpreted by a geotechnical engineer and/or a geologist after review of the drillers' field logs and soil samples and/or laboratory test results.
- 3. We define "Caved Level" as the depth below the existing ground surface at a boring location where the soils have collapsed into the borehole following removal of the drilling tools.
- 4. We define "Water Level" as the depth below the existing ground surface at a boring location to the level of water in the open borehole at the time indicated unless otherwise defined on the Soil Boring Records.
- 5. We define "at completion" for a boring as being the time when our drilling crew has completed the removal of all drilling tools from the borehole.
- 6. The Notes and Legend Record and the Soil Boring Records should not be separated.

RELATIVE PERCENTAGE TERMS no 0% trace <5% few 5 to <10% little 10 to <30%									
r	10	0%							
tra	ace	<5%							
fe	€W	5 to <10%							
lit	ttle 1	10 to <30%							
so	me 3	30 to < 50%							
TE	ST RESULT	S LEGEND							
q _p = Penetrometer	reading, ton/ft²								

RELATIVE MOISTURE TERMS AT TIME OF SAMPLING

Frozen or F = Frozen material
Dry = Dusty, dry to touch, absence of moisture
Moist or M = Damp to touch, no visible water
Wet or W = Visible free water

DRILLING METHODS LEGEND

HSA = Continuous flight hollow-stem augers

N-VALUE LEGEND

DS = Drove Stone

REMARKS LEGEND

NR = No Recovery OO = Organic Odor

SAMPLER TYPE LEGEND

Sample obtained from the auger flights

2-inch-outside-diameter, split-barrel sampler

Soils & Engineering Services, Inc.

1102 STEWART STREET ● MADISON, WISCONSIN 53713 Phone: 608-274-7600 ● 888-866-SOIL (7645) Fax: 608-274-7511 ● Email: soils@soils.ws

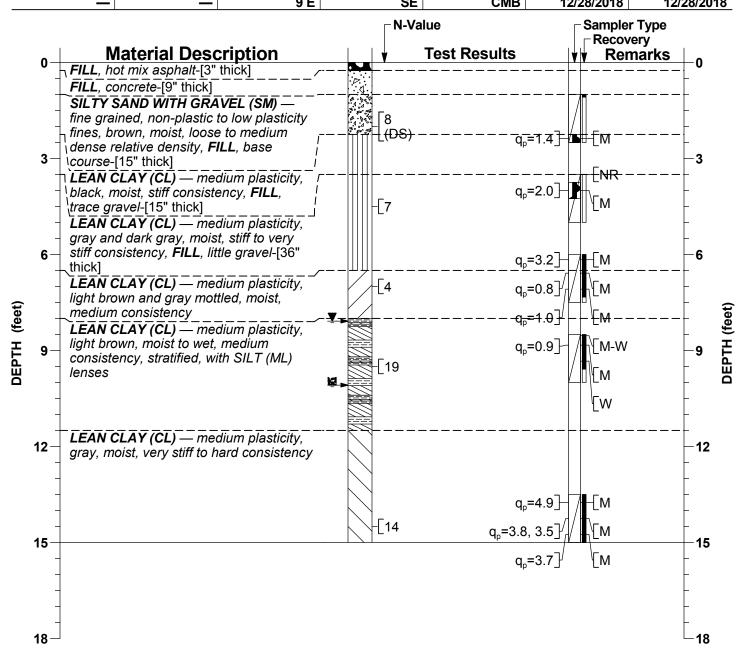
CONSULTING CIVIL ENGINEERS SINCE 1966

NOTES AND LEGEND RECORD

West Wilson Street S Broom Street - S Henry Street City of Madison, Dane County, Wisconsin

3/6 1/30" + gutter 340 West Wilson Street

General 9" northwest of southeast pavement edge in-line with lot line b/w 338 & 340 W Location: Wilson Street					Boring BH-1			
LATITUDE:	LONGITUDE:	COUNTY: Dane		CREW CHIEF: SWK	DRILL RIG: CME 75	PAGE: 1 of 1		
NORTHING:	EASTING:	TOWNSHIP: (Madison) 7 N	¹ / ₄ : NE	LOG REVIEW: CMB	HAMMER TYPE: Automatic	TOTAL DEPTH: 15'-0"		
STATION:	OFFSET:	RANGE:	1/4 1/4: QE	LOG QC:	DATE STARTED: 12/28/2018	DATE COMPLETED: 12/28/2018		



WATER LEVEL LEGEND	OTHER LEVEL LEGEND		DRILL	TOOL	CASING	DRILL DEPTH			HOLE	
T 01 411 of completion	101 411 Caved at assemblying		METHOD	SIZE	SIZE	FLUID	FROM	TO	DIA	
▼ 8'-1" at completion			HSA	2 ¹ / ₄ "	_	None	0'-0"	15'-0"	5.6"	
			SAMPLING	3 METHO	DD(S): AAS	HTO T 20	n6			
			SURFACE PATCH: Cold Mix Asphalt Patching Compound							
		BACKFILL: base course, Bentonite Chips, Caved Soil								

The Notes and Legend Record is considered a part of this Soil Boring Record.



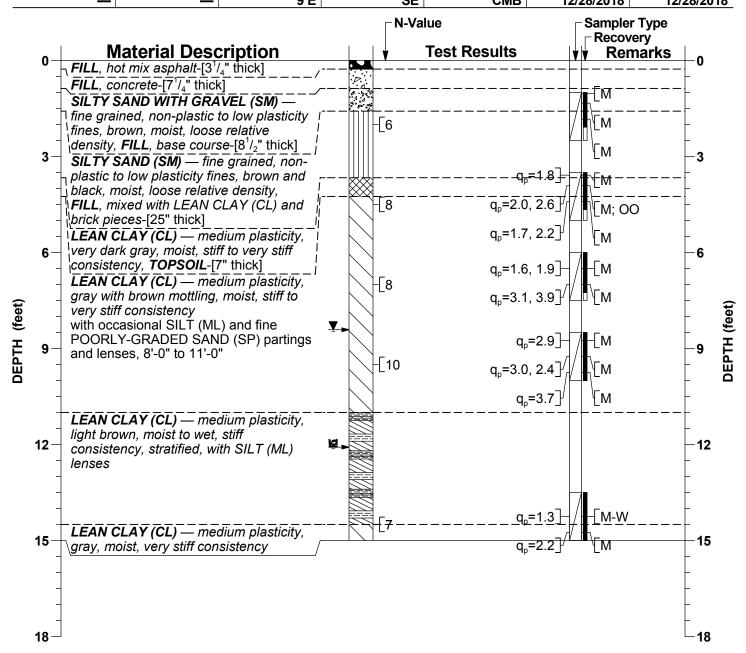
Soils & Engineering Services, Inc.

1102 STEWART STREET ● MADISON, WISCONSIN 53713 Phone: 608-274-7600 ● 888-866-SOIL (7645) Fax: 608-274-7511 ● Email: soils@soils.ws

CONSULTING CIVIL ENGINEERS SINCE 1966

SOIL BORING RECORD

West Wilson Street S Broom Street - S Henry Street City of Madison, Dane County, Wisconsin



WATER LEVEL LEGEND	OTHER LEVEL LEGEND							PTH	HOLE	
▼ 8'-5" at completion	2 12'-1" Caved at completion		METHOD	SIZE	SIZE	FLUID	FROM	TO	DIA	
<u>-</u>	- 12 1 Gavea at completion		HSA	$2^{1}/_{4}$ "	_	None	0'-0"	15'-0"	5.6"	
	SAMPLING METHOD(S): AASHTO T 206									
			SURFACE PATCH: Cold Mix Asphalt Patching Compound							
		BACKFILL: Auger Cuttings, Bentonite Chips, Caved Soil								

The Notes and Legend Record is considered a part of this Soil Boring Record.



Soils & Engineering Services, Inc.

1102 STEWART STREET ● MADISON, WISCONSIN 53713 Phone: 608-274-7600 ● 888-866-SOIL (7645) Fax: 608-274-7511 ● Email: soils@soils.ws

CONSULTING CIVIL ENGINEERS SINCE 1966

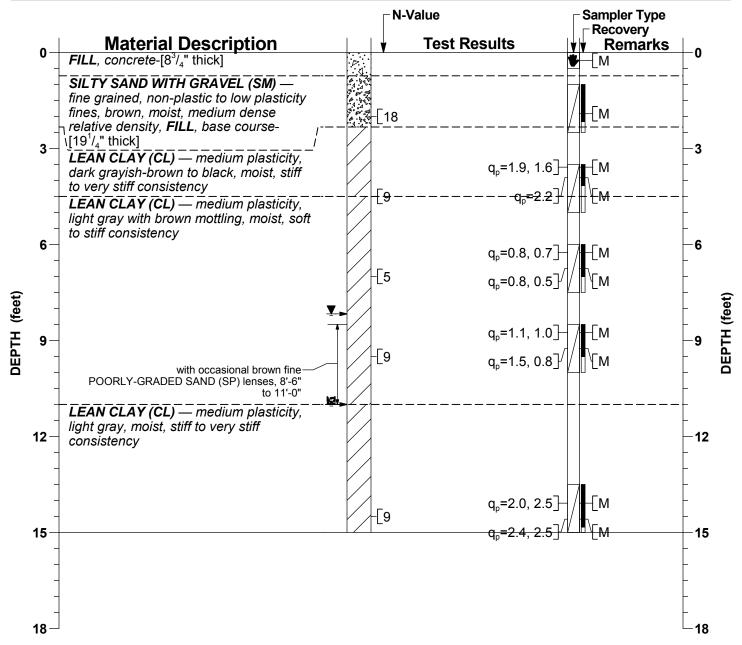
SOIL BORING RECORD

West Wilson Street S Broom Street - S Henry Street City of Madison, Dane County, Wisconsin

General Assuming S Broom Street is in east-west direction, this boring is 22 feet west of Lots 207/209 property line, 8.5 feet south of back of north curb

Boring BH-3

LATITUDE:	LONGITUDE:	COUNTY: Dane	SECTION: 23	CREW CHIEF: SJH	DRILL RIG: CME 75	PAGE: 1 of 1
NORTHING:	EASTING:	TOWNSHIP: (Madison) 7 N	¹ / ₄ : NE	LOG REVIEW: SLF	HAMMER TYPE (EFFICIENCY): Automatic (91%)	TOTAL DEPTH: 15'-0"
STATION:	OFFSET:	RANGE: 9 E	% %: SE	LOG QC:	01/02/2020	DATE COMPLETED: 01/02/2020



WATER LEVEL LEGEND	OTHER LEVEL LEGEND	DRILL	TOOL	CASING	DRILL	DEF	PTH	HOLE
▼ 8'-2" at completion	11' 0" Cayed at completion	METHOD	SIZE	SIZE	FLUID	FROM	TO	DIA
▼ 8-2 at completion	11'-0" Caved at completion	HSA	2 ¹ / ₄ "	_	None	0'-0"	15'-0"	6.3"
		SAMPLING METHOD(S): AASHTO T 206						
		SURFACE PATCH: Portland Cement (Sacrete) Patching Compound						
								прости
		BACKFILL	: Base C	ourse, Ben	tonite Chi	ps, Caved	Soil	1

The Notes and Legend Record is considered a part of this Boring Log Record.



Soils & Engineering Services, Inc.

1102 STEWART STREET ● MADISON, WISCONSIN 53713 Phone: 608-274-7600 ● 888-866-SOIL (7645) Fax: 608-274-7511 ● Email: soils@soils.ws

CONSULTING CIVIL ENGINEERS SINCE 1966

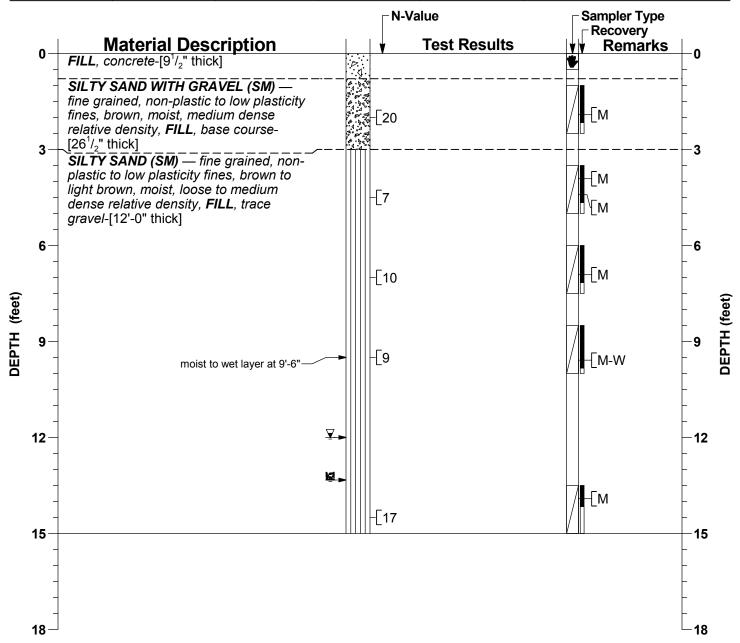
BORING LOG RECORD

S. Broom St. City of Madison, Dane County, Wisconsin

General Assuming S Broom Street is in east-west direction, this boring is 29 feet east Location: of Lots 310/314 property line. 7 feet south of back of north curb

Boring BH-4

OI LOIS 3 I	#3 14 property line	e, <i>r</i> neet South of i	Jack of Hortif Cur	U		,
LATITUDE:	LONGITUDE:	COUNTY: _	SECTION:	CREW CHIEF:	DRILL RIG:	PAGE:
_	<u> </u>	Dane	23	SJH	CME 75	1 of 1
NORTHING:	EASTING:	TOWNSHIP:	1/4:	LOG REVIEW:		TOTAL DEPTH:
	<u> </u>	(Madison) 7 N	NE NE	SLF	Automatic (91%)	15'-0"
STATION:	OFFSET:	RANGE:	1/4 1/4:	LOG QC:	DATE STARTED:	DATE COMPLETED:
		9 E	SE	CMB	01/02/2020	01/02/2020



WATER LEVEL LEGEND	OTHER LEVEL LEGEND	DRILL	TOOL	CASING	DRILL	DEF	PTH	HOLE
7 401 011 1	Maria 4.01 411 O accorded to a considerition	METHOD	SIZE	SIZE	FLUID	FROM	TO	DIA
▼ 12'-0" at completion		HSA	2 1/4"	_	None	0'-0"	15'-0"	6.3"
		SAMPLING METHOD(S): AASHTO T 206						
		SURFACE PATCH: Portland Cement (Sacrete) Patching Compound						
		BACKFILL: Base Course, Auger Cuttings, Bentonite Chips, Caved Soil						

The Notes and Legend Record is considered a part of this Boring Log Record.



Soils & Engineering Services, Inc.

1102 STEWART STREET • MADISON, WISCONSIN 53713 Phone: 608-274-7600 • 888-866-SOIL (7645) Fax: 608-274-7511 • Email: soils@soils.ws

CONSULTING CIVIL ENGINEERS SINCE 1966

BORING LOG RECORD

S. Broom St. City of Madison, Dane County, Wisconsin